#### Protection of vulnerable benthos communities in the northern Barents Sea

Lis L. Jørgensen and Geir Huse (IMR) Gunnstein Bakke (Norwegian Fishery Directorate) & Alf Håkon Hoel (University of Tromsø)



PAME – EA 2nd EA Conference 25-27 June, Bergen, Norway

#### Talk about:

The cooperation between <u>Science</u> (*Institute of Marine Research*) and <u>Management</u> (*Directorate of Fisheries* and *Ministry of Trade, Industry and Fisheries*) on protection of bottom areas in the Barents Sea



«Evaluate the need for changing the regulations of bottom trawling in the Norwegian Economic Zone, the Fishery Zone of Jan Mayen and in the Fishery Protection Zone of Svalbard»



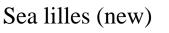
### Norwegian Nature Management: to take care of a representative selection of Norwegian Nature (NNs)

New and existing fishery areas



#### Various VMEs to establish MPAs

Geodia-areas








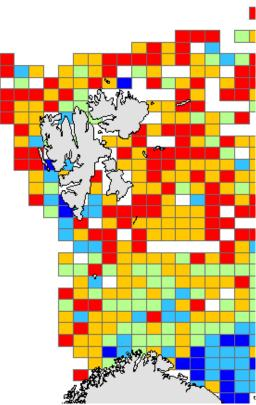


Soft Corals



## Community vulnerability includes both VMEs and NNs







Vulnerable species

Jørgensen et al (2019) Impact of multiple stressors on sea bed fauna in a warming Arctic. Marine Ecology Progress Series.

## The Norwegian Directorate of Fisheries proposed:

Areas far-north to be divided into new and existing fishing areas.

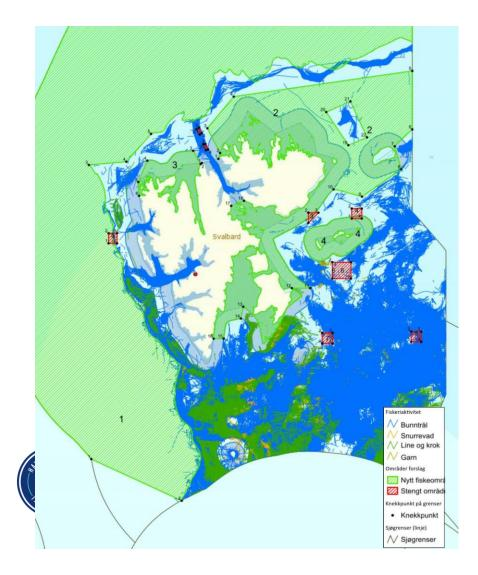
New areas with high benthic biodiversity and complex habitats closed in order to conserve general species-diversity (NNs) and to avoid large catches of «by-catch».

These NN areas shall not be used without prior seabed mapping.

To establish 10 areas within the «existing fish-areas» were fishery are banded in order to protect a variety of different VMEs and NNs.



#### **Proposed areas**



Blue = bottom trawling and hence existing fishing grounds

Green = NN protected in new fishing areas, and not to be used without prior mapping

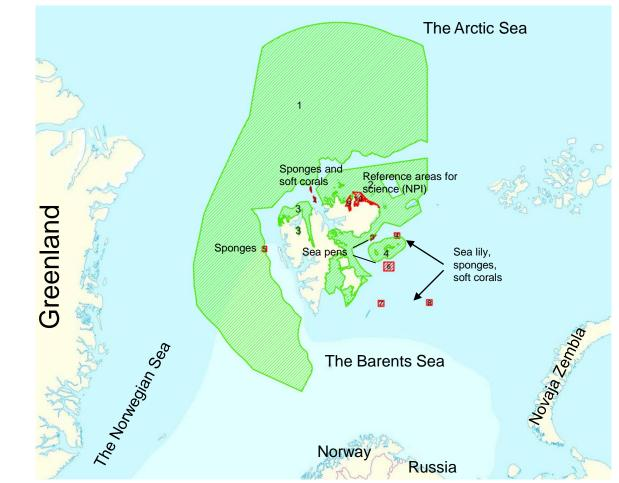
Red = fisheries banned in order to protect a variety of VMEs

#### What will be needed

- Data flowing from science to the developed Directorate management tool (ArcGis based mapping).
- Continuation of the *time and cost* efficient standardized long-term monitoring of the sea bed (i.e. the Join RU-NO Ecosystem Survey)
- The Catchability of commercial trawl of species and habitats to be measured
- Suggestion: Definition of relevant threshold values
  - Trawl intensity Species Vulnerability Economy

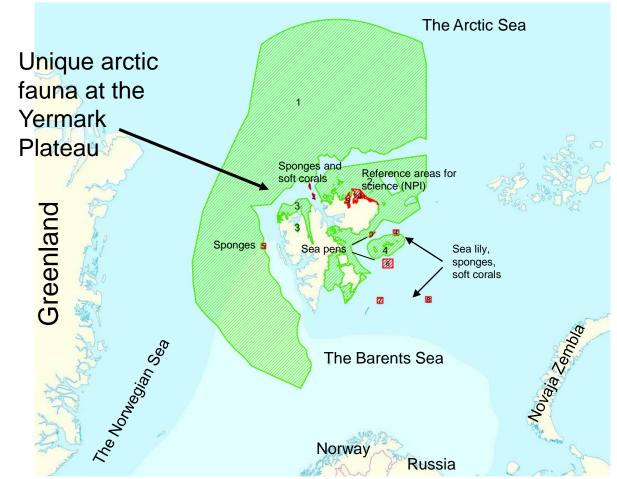


# The 29. mars 2019, the Norwegian Government adopted a regulation for waters under Norwegian jurisdiction




Special attention given to equipment for fisheries that are different from traditional use.


# The 29. mars 2019, the Norwegian Government adopted a regulation for waters under Norwegian jurisdiction



Special attention given to equipment for fisheries that are different from traditional use.



Jørgensen et all (2017) "Benthos" In: CAFF. State of the Arctic Marine Biodiversity Report (SAMBR). Conservation of Arctic Flora and Fauna, Akureyri Iceland.



Jørgensen et all (in prep until 2020) "Marine invertebrates" Chap 6b In: REGULAR PROCESS FOR GLOBAL REPORTING AND ASSESSMENT OF THE STATE OF THE MARINE ENVIRONMENT, INCLUDING SOCIOECONOMIC ASPECTS (WOA 2). UN.



#### For the long term monitoring and scientific work:

Thank to the joint Norwegian-Russian Ecosystem cruise of IMR and PINRO, all colleagues and staff on the ships, in the laboratories, and the offices.

Thank to all colleagues within: the Norwegian Fishery Directorate the Norwegian Management plan the Pan-Arctic Circumpolar Biodiversity Monitoring Plan (Arctic Council) the ICES secretariat and working groups - for their interest in this work and for implementing it into plans and reports.

Thanks to: the Fram Centre for funding the VULRES project RCN for funding SI\_ARCTIC (228896) and TIBIA (228880)



### Defined Ecosystem: NEZ of the LME

**Describe**: Mega-fauna on the sea bed

**Objective**: to safeguard Norwegian Nature (NN) and protect Vulnerable Marine Ecosystems (VME)

**Assessment**: quantifying NNs and VMEs.



Management: establish closed areas, including MPAs for trawling